PRELIMINARY SITE INVESTIGATION

Little Mindil

Prepared for:

KTT Investment Pty Ltd 459 Harris Street, Ultimo NSW 2007



PREPARED BY

SLR Consulting Australia Pty Ltd
ABN 29 001 584 612
Unit 5, 21 Parap Road
Parap NT 0820 Australia
(PO Box 1300 Parap NT 0804)
T: +61 8 8998 0100 F: +61 2 9427 8200
E: darwin@slrconsulting.com www.slrconsulting.com

BASIS OF REPORT

This report has been prepared by SLR Consulting Australia Pty Ltd with all reasonable skill, care and diligence, and taking account of the timescale and resources allocated to it by agreement with KTT Investment Pty Ltd (the Client). Information reported herein is based on the interpretation of data collected, which has been accepted in good faith as being accurate and valid.

This report is for the exclusive use of the Client. No warranties or guarantees are expressed or should be inferred by any third parties. This report may not be relied upon by other parties without written consent from SLR

SLR disclaims any responsibility to the Client and others in respect of any matters outside the agreed scope of the work.

DOCUMENT CONTROL

Reference	Date	Prepared	Checked	Authorised
680.30010-R01	29 June 2021	Sarah Doherty	Paul Turyn	Paul Turyn
680.30010-R01	28 May 2020	Sarah Doherty	Paul Turyn	Paul Turyn



CONTENTS

1	INTR	ODUCTIO	ON	4
	1.1	Object	tives	4
	1.2	Scope	e of Works	4
2	SITE I	NFORMA	ATION	5
	2.1	Site Id	dentification	5
	2.2	Surro	unding Environment	8
		2.2.1	Surrounding Land Uses and Activities	8
		2.2.2	Regional Geology	8
		2.2.3	Regional Topography	8
		2.2.4	Registered Groundwater Bore Information	8
		2.2.5	Acid Sulphate Soils	9
3	SITE I	HISTORY	,	9
	3.1	Histor	rical Aerial Imagery	9
	3.2	Cultur	ral Heritage	10
	3.3	Previo	ous Investigations	12
4	INITI	AL SITE II	NSPECTION	12
5	PREL	IMINARY	CONCEPTUAL SITE MODEL	12
6	SUM	MARY, C	ONCLUSIONS, AND RECOMMENDATIONS	17
7	REFE	RENCES		19
0	1 10417	TATIONS		20



1 Introduction

KTT Investment Pty Ltd (the Client) have commissioned SLR Consulting Australia Pty Ltd (SLR) to undertake a Preliminary Site Investigation (PSI) at 25 Gilruth Avenue, The Gardens, Northern Territory, also known as Little Mindil (the Site). This report outlines the findings of this PSI and subsequent recommendations.

The findings of this PSI are based on review on publicly available historical data, masterplan documentation provided by the Client and observations made by SLR representatives during an initial site inspection.

1.1 Objectives

SLR understands the purpose of this PSI was to provide a preliminary assessment on the potential contamination status of the Site. The objectives of this PSI are as follows:

- Identify site and surrounding landholding characteristics and current conditions.
- Identify past or current uses and activities at the site and in the surrounding area that have potential to contaminate land and groundwater.
- Identify Contaminants of Potential Concern (CoPC) based on past or current activities.
- Provide preliminary advice on whether there were contaminating activities at the Site that would preclude the Site from being suitable for its intended use.
- Recommend further assessment necessary (if required) to inform the suitability of the site for its intended use.

1.2 Scope of Works

This PSI was undertaken in general accordance with the following guidelines.

- National Environment Protection Council (1999, 2013 revision), National Environment Protection (Assessment of Site Contamination) Measure (ASC NEPM).
- NT EPA 2017, Northern Territory Contaminated Land Guideline, Northern Territory Environmental Protection.

The scope of works undertaken as part of this PSI included the following.

- Review available historical aerial photographs of the property and immediate surrounds.
- Review relevant and available Northern Territory Government records (which may include zoning, building
 and services plan approvals, water and air quality data, waste management, proximity to environmentally
 sensitive areas, proximity to local surface waters and proximity to groundwater resources).
- Review all available geological, hydro-geological, and heritage information.
- Review existing assessments/documents/reports (where available).
- Undertake an initial site inspection and walkover to aid in the development of this PSI
- Preparation of this PSI report.



2 Site Information

2.1 Site Identification

The Site existed as part Lot 7651 of Town of Darwin Plan S2009/255A-B. A copy of the City of Darwin *Survey Plan* for the Site is provided in **Appendix A**. Refer to **Figure 1** for a current aerial image at the time of this investigation and **Figure 2** for a copy of the Site location map. A summary of the property identification information is detailed below in **Table 1**, with the historic Land Title documentation provided in **Appendix B.**

The Site is commonly known as Little Mindil and is directly adjacent to Little Mindil Beach foreshore to the northwest. At the time of this assessment, the Site consisted of a large, unoccupied grassed area and an open air bitumen carpark adjoining the neighbouring casino carpark.

Table 1 Summary of Property Information

Site Information	Details
Site Owner	SKYCITY Australia Pty Ltd (ACN 090 0828 612)
Site Address	25 Gilruth Avenue, The Gardens, Northern Territory
Parcel Reference	Lot 7651 of Town of Darwin Plan S2009/255A-B
Site Area	51,300m ²
Current Occupier/Land use	230 space open air bitumen carpark and associated landscaping and open air grassed area known as "Gala Lawns" which has been used for gala events and helicopter landings.
Proposed Future Land Use	Multi-storey hotel and Multiple private dwellings with pools
Current Zoning	Tourist Commercial (TC)
Local Government	Town of Darwin
Central GPS Coordinates	Latitude: 12°26'58.9"S Longitude: 130°49'45.7"E





5/21 Parap Road PARAP, NT 0801 AUSTRALIA


www.slrconsulting.com

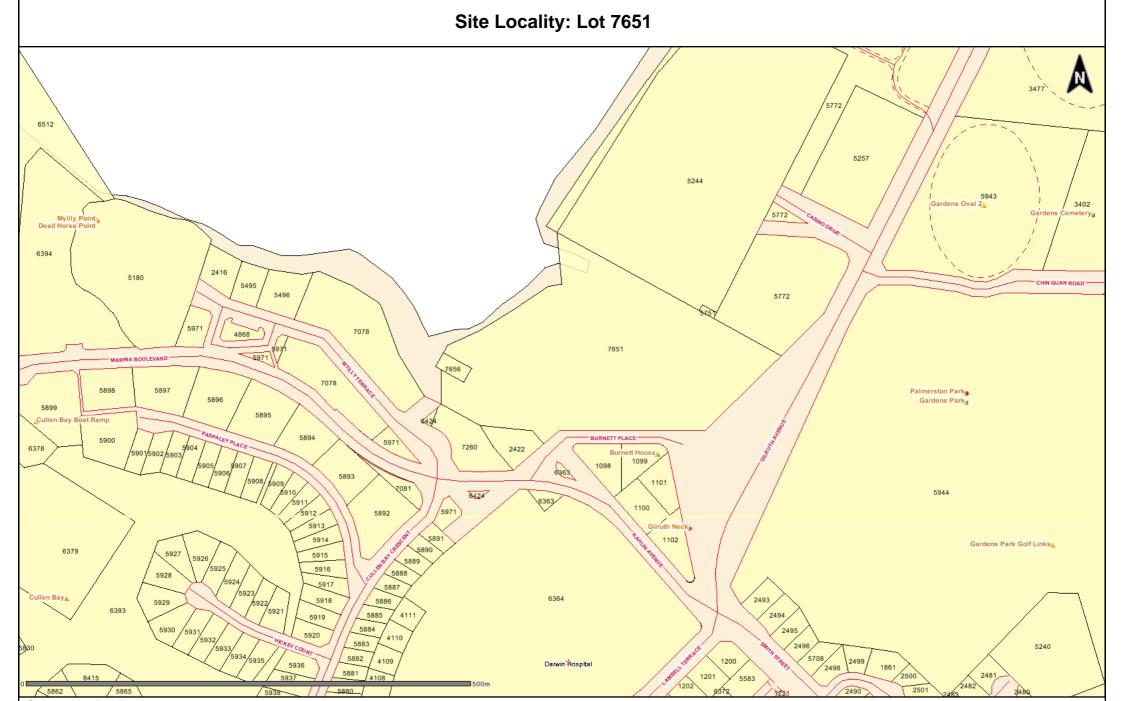
The content contained within this document may be based

on third party data.

SLR Consulting Australia Pty Ltd does not guarantee the accuracy of such information.

Project No.:	A00.0094
Date:	27-May-2020
Drawn by:	S.Doherty
Scale:	1:2,863
Sheet Size:	A4
Projection:	GDA 1994 MGA Zone 52





Created by Public User
Bottom Left: -12° 27' 11", 130° 49' 23" Top Right: -12° 26' 47", 130° 50' 04" Approximate Scale: 1:4,300 Datum: GDA 1994 Data for information purposes only - accuracy not guaranteed N.T. Land Information System Copyright Northern Territory of Australia

Map Center: 130° 49' 44.1" E, 12° 26' 59.5" S

2.2 Surrounding Environment

2.2.1 Surrounding Land Uses and Activities

A summary of the properties adjacent to the Site at the time of this assessment is detailed in Table 2.

Table 2 Summary of surrounding land uses

Direction	Description
North	Mindil Beach Casino and Resort complex (formerly known as SkyCity Casino).
North East	Sewer pump station and open air carpark and road reserve for Mindil Beach Casino A registered sacred site exists within the lot boundary to the north north-east, see Section 3.2 for further detail. Mindil Creek flows along the length of the site, within a Restricted Works Area (see Section 3.2).
North West	Little Mindil Beach. Electrical substation.
South	Heritage zone "Myilly Point Heritage Precinct" including Burnett House, Mines House, Audit House and Magistrates House. Beyond this is a historic site known to have contained the old Darwin hospital which is currently undergoing remediation works for development as a public open space.
South West	Multi level residential buildings
West	Vacant Lot, Myilly Point Park (public open space) and the Cullen Bay Marina
East and South East	Gardens Park Golf Course

2.2.2 Regional Geology

A review of the *Darwin Northern Territory Australian 1:250,000 Geological Series* map (NTDME, 1988) indicated the strata which underlay the Site consisted of kaolinitic claystone, commonly radiolaria-rich, silty in places, montmorillonitic, glauconitic and calcareous when fresh; basal conglomerate; minor bioturbated siltstone, carbonate, sandy claystone and clayey sandstone. Refer to **Appendix C** for an extract of the geological series map.

2.2.3 Regional Topography

Topography from the *Northern Territory Government's Department of Infrastructure, Planning and Logistics* depict the Site as relatively flat with no significant change in ground level elevation. An escarpment to the south and south west of the Site rises sharply along the boundary and a creek exists to the north and north east of the Site. There is a registered sacred site (discussed in further detail in **Section 3.2** and shown in **Figure 3**) close to the creek which appears to be slightly lower in elevation than the grassed area and carpark on the site. Refer to **Appendix D** for the topographic maps of the area.

2.2.4 Registered Groundwater Bore Information

A search of the Department of Environment and Natural Resources (DENR) *Natural Resource Maps* online database (DENR, 2020) indicated that no registered groundwater bores existed on the Site. The search further indicated that four registered groundwater bores existed within a 500 metre radius of the Site. **Table 3** provides a summary of the location and details of the identified registered bores. Refer to **Appendix E** for copies of the registered bore reports.



Table 3 Summary of registered bore search

Registered Number	SWL (mbgs)	Total Depth (mbgs)	Yield (L/s)	Distance from site boundary
RN000953	NR	33.5	0.13	360m north-west
RN002756	24	18.3	Monitoring well	300m south
RN000954	NR	65.2	0.25	360m north-west
RN000955	NR	66.8	0.25	310m west

SWL = static water level

mbgs = metres below ground surface

L/s = Litres per second

NR = Not Recorded

2.2.5 Acid Sulphate Soils

Acid Sulphate Soils (ASS) are a characteristic natural feature of lowland coastal environments in Darwin, particularly where landform elevations are below 5m Australian Height Datum (AHD). ASS contain highly reactive iron sulphides generally in the form of framboidal pyrite. ASSs are benign when in a waterlogged state. However, when these soils are drained or excavated, oxygen from the atmosphere reacts with the iron sulphides in the soil resulting in the production of sulphuric acid and the potential release of metal compounds from disturbed soils.

A review of the *Land Systems of the Northern Part of the NT (1:250,000)* indicated the following ASS properties were applicable to the Site.

- The Site exists within the Darwin Coastal geomorphic zone and is classified as level tidal flats with channels and estuaries and minor dunes.
- Common occurrence of ASS can be expected on tidal flats, coastal floodplains and some coastal sand plains.

3 Site History

3.1 Historical Aerial Imagery

A review of the NT Archives Aerial Photography Index was undertaken to provide supporting evidence of the past and present land uses and activities undertaken on or surrounding the Site. Refer to **Appendix F** for a copy of the historical aerial photographs. **Table 4** provides a summary of historical information identified through these searches.

Table 4 Summary of historical aerial and satellite imagery review

Date	Description
1941	Undeveloped land with apparent woody vegetation. The Casino Lot is also undeveloped in this image. The heritage houses at Myilly Point are observable in this image.
1975	Post Cyclone Tracy, debris from buildings to the west atop the escarpment has been spread across the Site. The electrical substation on to the west of the Site is now in place. Woody vegetation has been cleared
	and dirt roads transect the Site. Some development including land clearing has occurred across the neighbouring casino Lot.



Date	Description
1999	Earthworks have been undertaken along the north-western foreshore potion of the Site and with new access tracks installed. Apparent imported fill material of unknown origin is observable in this picture. The flow of Mindil creek appears to have been altered through these works. The casino and carpark are observable in this image.
2008	The Site appears largely unchanged from previous image. Multi-storey residential buildings have been constructed to the south-west.
2009	The Site appears largely unchanged from previous image.
2010	Installation of footbridges across Mindil creek, the bitumen carpark area and access road from the casino carpark are underway in this image. Significant clearing of vegetation along the southern site boundary has occurred and grass installed on the northern area.
2012 - 2016	The Site appears largely as it does today, with temporary infrastructure relating to events on the Gala lawns observable in some images.

3.2 Cultural Heritage

A search of the Northern Territory Heritage Register (NT Heritage Council, 2020) indicated that no public record of heritage listings exists within the Site however, there are a number of heritage listed buildings to the south west of the site within the Myilly Point area.

Registered Sacred Site 5073-89, a burial site, exists within the boundary of the Site, shown in the exert from the Aboriginal Areas Protection Authority (AAPA) certificate in **Figure 3**. A restricted works area is also defined along Mindil Creek and surrounding the Sacred Site.

Tumarkin (2004) reports that during construction works for the Casino between 1977 and 1980, human remains were uncovered in the Mindil Beach sand dunes. Human remains were reportedly again encountered in the area during excavation works in 1991.





3.3 Previous Investigations

Multiple potential sources of contamination at the Site have been identified through this PSI, with further detail provided in the preliminary conceptual site model in **Section 5**.

In more recent years, development has been undertaken including a 230 space bitumen carpark, installation of underground services, landscaping of the Gala Lawns area and installation surrounding pedestrian walkways and footbridges.

It is possible that land quality assessment works, and potentially remediation, would have been carried out prior to development works, although SLR have not been able to source such reports.

As such, potential areas and contaminants of concern identified in this report are provided without consideration or review of any remediation works that may have been undertaken.

4 Initial Site Inspection

An initial inspection of the Site was undertaken on 28 May 2020 by an experienced SLR representative. The following details a summary of the observations and findings of the initial site inspection. A photography log supporting these observations is provided in **Appendix G.**

- Members of the public were observed across the Site throughout the inspection exercising, camping and fishing.
- Information signs (shown photo log) describe the Site as a dumping ground after the 1942 bombing of Darwin and 1974 Cyclone Tracy impact.
- The footpath adjacent to the foreshore to the north of the Site has collapsed and is barricaded by temporary fencing.
- Evidence of fly tipping in Mindil Creek was observed.
- Environmental weeds are established along the cliffs to the south west of the Site.

5 Preliminary Conceptual Site Model

This preliminary conceptual site model (CSM) has been developed in accordance with the ASC NEPM, which draws upon the ASTM E1689-95 (2014) Standard Guide for Developing Conceptual Site Models for Contaminated Sites (ASTM E1689). This CSM has been developed to determine the presence of plausible complete exposure pathways from potential contamination sources to susceptible receptors such as humans and/or environmental values. As per ASTM E1689, definitions of the key elements of the complete exposure pathways are as follows.

- Contaminants any substance, including any radiological material, that is potentially hazardous to human health and/or the environment and is present in the environment at concentrations above background levels.
- Source the location from which a contaminant(s) has entered or may enter a physical system. A source may be of primary or secondary origin.
- Environmental Receptor humans and other living organisms potentially exposed to and adversely affected by contaminants because they are present at the source(s) or along contamination migration pathways.



- Migration Pathway the course through which contaminants in the environment may move away from the source(s) to potential environmental receptors.
- Exposure Route the process by which a contaminant or physical agent in the environment comes into direct contact with the body, tissues, or exchange boundaries of an environmental receptor or organism. Examples include (but are not limited to) ingestion, inhalation, dermal absorption, root uptake, and gill uptake.

It should be noted that as no intrusive investigation was conducted as part of this PSI as such, no definitive assessment of the presence/absence of contamination associated with these sources of contamination can be made.

.



 Table 5
 Potential contamination and sources

Contaminants of Potential Concern	Potential Sources	Potential transport mechanisms	Potential exposure pathways	Potential Receptors
Asbestos Containing Material	 Dispersal of debris from Cyclone Tracy impact Remnant impact of historic dumping following 1942 bombing of Darwin and 1974 Cyclone Tracy impact. Fill of unknow origin imported during historic earthworks projects. 	Aerial dispersion and distribution contaminants.	Inhalation of contaminated material, such as vapour or dust.	 On-site recreational land users Off-site residential and recreational land users Potential future on-site commercial/industrial workers
ASS/PASS	 Proximity to coastal/tidal areas. 	Disturbance and mismanagement of ASS/PASS material during earthworks	Ingestion of contaminated material.Dermal contactPlant uptake	Ecological flora & fauna

Contaminants of Potential Concern	Potential Sources	Potential transport mechanisms	Potential exposure pathways	Potential Receptors
Heavy metals	 Fill of unknow origin imported during historic earthworks projects. Remnant impact of historic dumping following 1942 bombing of Darwin and 1974 Cyclone Tracy impact. Mobilisation following disturbance ad mismanagement of ASS/PASS material 	 Migration of surface contaminants, impacted soil, or leachable contaminants via hydraulic surface flow during periods of inclement weather. Bioaccumulation of contaminants in aquatic fauna. 	 Inhalation of contaminated material, such as vapour or dust. Bioaccumulation of contaminants in aquatic fauna. Ingestion of contaminated material. 	 On-site recreational land users Off-site residential and recreational land users Potential future on-site commercial/industrial workers Ecological flora & fauna
Hydrocarbons	 Fill of unknow origin imported during historic earthworks projects. Spills relating to historic development projects. Remnant impact of anecdotal historic dumping following 1942 bombing of Darwin and 1974 Cyclone Tracy impact. 	 Migration of surface contaminants, impacted soil, or leachable contaminants via hydraulic surface flow during periods of inclement weather. Bioaccumulation of contaminants in aquatic fauna. 	 Inhalation of contaminated material, such as vapour or dust. Ingestion of contaminated material. 	 On-site recreational land users Off-site residential and recreational land users Potential future on-site commercial/industrial workers Ecological flora & fauna

Contaminants of Potential Concern	Potential Sources	Potential transport mechanisms	Potential exposure pathways	Potential Receptors
Polychlorinated Biphenyls	 Remnant impact of historic dumping following 1942 bombing of Darwin and 1974 Cyclone Tracy impact. Electrical substation to the west of the site. 	 Migration of surface contaminants, impacted soil, or leachable contaminants via hydraulic surface flow during periods of inclement weather. Bioaccumulation of contaminants in aquatic fauna. 	 Inhalation of contaminated material, such as vapour or dust. Ingestion of contaminated material. 	 On-site recreational land users Off-site residential and recreational land users Potential future on-site commercial/industrial workers Ecological flora & fauna



6 Summary, Conclusions, and Recommendations

KTT Investment Pty Ltd (the Client) have commissioned SLR Consulting Australia Pty Ltd (SLR) to undertake a Preliminary Site Investigation (PSI) at 25 Gilruth Avenue, The Gardens, Northern Territory, also known as Little Mindil (the Site).

SLR understands the purpose of this PSI was to provide a preliminary assessment on the potential contamination status of the Site. The objectives of this PSI are as follows:

- Identify site and surrounding landholding characteristics and current conditions.
- Identify past or current uses and activities at the site and in the surrounding area that have potential to contaminate land and groundwater.
- Identify Contaminants of Potential Concern (CoPC) based on past or current activities.
- Provide preliminary advice on whether there were contaminating activities at the Site that would preclude the Site from being suitable for its intended use.
- Recommend further assessment necessary (if required) to inform the suitability of the site for its intended use.

The Site as it currently exists was observed to contain a 230-space open air bitumen car park including landscaped garden beds, Power and Water infrastructure including underground services, a large grassed area known as the "Gala Lawns" used for events and helicopter landings and a series of concrete pedestrian pathways including footbridges across Mindil Creek.

Mindil Creek flows through the Site and, in accordance with the AAPA certificate, is a Restricted Works Area. Adjacent to the creek is a Registered Sacred Site and known burial ground, also listed on the Site's AAPA certificate. Human remains are reported to have been encountered in previous excavation works in the area in the late 1970's and early 1990's, including during development of the neighbouring Casino (Tumarkin, 2004).

The Site is surrounded by a mix of tourist commercial, public open space and residential areas, including the Casino to the north, Little Mindil beach to the west, heritage listed buildings atop the escarpment to the south and the Gardens Park golf course to the east.

Based on this PSI, SLR has identified the following potential sources of contamination relating to the site and past land use:

- Fill of unknow origin imported during historic earthworks projects.
- Remnant impact of anecdotal historic dumping following 1942 bombing of Darwin and 1974 Cyclone Tracy impact.
- Mobilisation of heavy metals following disturbance and mismanagement of ASS/PASS material
- Proximity of the Site to coastal areas and tidal muds.
- Potential spills during historic development projects.
- Adjacent substation within the Site which may have used PCB containing transformer oils

Related to these sources, SLR has identified the following Contaminants of Potential Concern:

Asbestos Containing Material



- Heavy metals
- Acid Sulfate Soils
- Polychlorinated Biphenyls
- Hydrocarbons

It should be noted that as no intrusive investigation or laboratory analytical assessments were conducted as part of this PSI as such, no definitive assessment of the presence/absence of contamination can be made.

SLR recommends further investigation including intrusive investigation and laboratory analytical assessment of surface and subsurface samples be undertaken to further investigate the above outlined potential for contamination to exist on the Site. If required. SLR can develop and provide a Sampling Analysis and Quality Plan to inform such an investigation.

This Preliminary Site Investigation report must not be reproduced except in full and must be read in conjunction with the Limitations outlined in Section 8 of this report.



References 7

ASC NEPM 2013, "National Environment Protection (Assessment of Site Contamination) Measure 1999, as amended in 2013". National Environment Protection Council.

ASTM 2014 "Standard Guide for Developing Conceptual Site Models for Contaminated Sites." ASTM E1689-95. American Society for Testing and Materials ASTM International.

Department of Environment and Natural Resources 2008 "Land Systems of the Northern Part of the NT (1:250,000)" Northern Territory Government.

Department of Environment and Natural Resources 2018 "Natural Resource Maps" Northern Territory Government.

NTDME 1988 "Darwin Northern Territory Australian 1:250,000 Geological Series Sheet SD 52-4." Northern Territory Geological Survey. Second Edition. 1988.

NT EPA 2017, "Northern Territory Contaminated Land Guideline"

NT EPA 2013, "Guidelines for Consultants Reporting on Environmental Issues"

Tumarkin, M 2004, "First as a tragedy, second as a farce: traumascapes, memory and the curse of indifference" Overland, Vol. 175 pp. 22-26

WA Department of Health 2009, "Guidelines for the assessment, Remediation and management of Asbestoscontaminated sites in Western Australia"

WA Department of Health 2019 "Guidelines for the Assessment, Remediation and Management of Asbestos Contaminated Sites in Western Australia, Consultation Draft"

Wuana, R. and Okieimen, F. 2011, "Heavy Metals in Contaminated Soils: A Review of Sources, Chemistry, Risks and Best Available Strategies for Remediation", Analytical Environmental Chemistry Research Group, Benue State University Makurdi, Nigeria



8 Limitations

The following information will assist in understand the uncertainties relating to the interpretation of the data obtained during this investigation and the recommendations presented in the report and help with assessment and interpretation of the report.

SLR assumes no responsibility for the quality or accuracy of data obtained from external sources, or for occurrences outside the scope of works defined in this report.

All work conducted, and reports produced by SLR are prepared for a particular Client's objective and are based on a specific scope, conditions and limitations, as agreed upon between SLR and the Client. Information and/or report(s) prepared by SLR may therefore not be suitable for any use other than the intended objective.

Before passing on to a third party any information and/or report(s) prepared by SLR, the Client is to inform fully the third party of the objective and scope, and all limitations and conditions, including any other relevant information which applies to the information and/or report(s) prepared by SLR.

It is the responsibility of third parties to investigate fully to their satisfaction if any information and/or report(s) prepared by SLR, is suitable for a specific objective.

Services were conducted in a conscientious and professional manner. The nature of the task, however, and the likely disproportion between any damage or loss which might arise from the work and any report prepared as a result and the cost of our services is such that SLR cannot guarantee that all issues of concern/contamination have been identified.

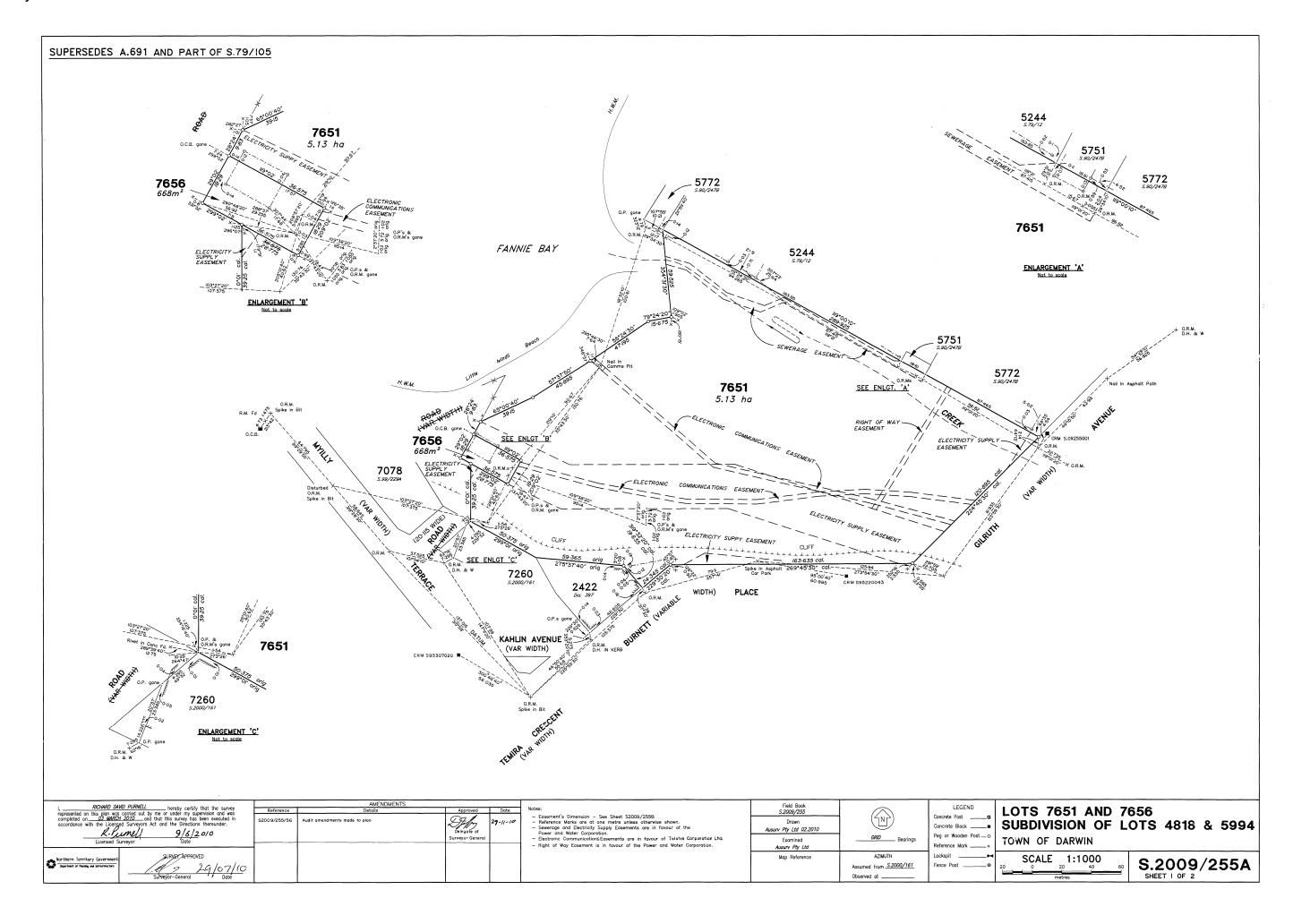
The report(s) and/or information produced by SLR should not be reproduced and/or presented/reviewed except in full.



APPENDIX A

Survey Plan





Viewed at 09:16:50 on 27/05/2020 Page 1 of 1.

APPENDIX B

Historic Land Titles



APPENDIX C

Darwin Northern Territory Australian 1:250,000 Geological Series (Extract)





APPENDIX D

Regional Topography

GARDENS **GARDENS** 1:2 500 NORTHERN TERRITORY 5073-23241 699 100 E 8 624 300 N 8 624 200 N 8 624 100 N 8 624 000 N 8 623 900 N 8 623 800 N 8 623 500 N 8 622 800 N 8 622 700 N 698 800 E 698 900 E 699 000 E 699 100 E 699 500 E 699 600 E 1:2 500 LOCALITY DIAGRAM Adjoining Mapsheets Northern Territory ORTHOGRAPHIC MAP CONTOUR INTERVAL: 1 metre CURRENCY OF TOPOGRAPHY: 1 Jul 2016 GRID CONVERGENCE 0.4° Dept of Infrastructure, Planning and Logistics HORIZONTAL DATUM: GDA94 GARDENS CURRENCY OF CADASTRE : **VERTICAL DATUM:** Land Services Division SOURCE MAP SCALE: PROJECTION: 1:2 500 Ground Floor, Arnhemica Building, Parap GPO Box 1680 Darwin NT 0801 This map was produced on the Geocentric Datum of Australia (GDA 94). 5073-23241 http://www.nt.gov.au/dlpe For most practical purposes GDA94 coordinates and satellite derived (GPS) coordinates based on the World Geocentric System 1984 (WGS84) are the same. True north, grid north and magnetic north are shown diagrammatically for the centre of this map. Magnetic north is correct for 2009 and This map has been compiled without field verification. The representation of a road or track on this map is not necessarily evidence of a Public Right of Way. 5073-23243 5073-23242 5073-23213 Horizontal Accuracy: Expected accuracy of well defined detail is within 0.5mm at source map scale. moves easterly about 0.1° every ten years. Vertical Accuracy: 90% of elevations are correct to within one half the contour interval at source map scale. Compilation: By digital photogrammetric methods without field verification © Northern Territory of Australia This map has been automatically generated and may contain errors.

1:2 500 5073-23244 NORTHERN TERRITORY



This map was produced on the Geocentric Datum of Australia (GDA 94).

For most practical purposes GDA94 coordinates and satellite derived (GPS) coordinates based on the World Geocentric System 1984 (WGS84) are the same.

This map has been compiled without field verification. The representation of a road or track on this map is not necessarily evidence of a Public Right of Way.

Horizontal Accuracy: Expected accuracy of well defined detail is within 0.5mm at source map scale.

Vertical Accuracy: 90% of elevations are correct to within one half the contour interval at source map scale.

Compilation: By digital photogrammetric methods without field verification

This map has been automatically generated and may contain errors.

True north, grid north and magnetic north are shown diagrammatically for the centre of this map. Magnetic north is correct for 2009 and

moves easterly about 0.1° every ten years.

5073-23312

5073-23243

1:2 500

5073-23244

Ground Floor, Arnhemica Building, Parap GPO Box 1680 Darwin NT 0801

http://www.nt.gov.au/dlpe

APPENDIX E

Bore Reports



Page 1 of 1

		The M					
	NT	NATES	R RESOURCE	S RDANC	<u></u>	*RNC0095	i3* ► ; } •
						•	
	BC)KE	DATA	SHEE			
					<u> </u>	· · · · · · · · · · · · · · · · · · ·	<u>.</u>
}	yilly Poir	ıt.	3.57	INI	DEX No.	80/207	jy. j
LOCALITY Darwin		· · · · · ·		RE	G. No.	953	
DEPTH 110' 33	-5			FIL	E No.		
CASINGS			PERFORAT SCREENS	TIONS			
LOCATION /		E N	SURFACE R.L.	B M LEVEL	DATUM		egylaten: of g
CONTRACTOR.		ORILLER.	Treacr	DATE	1D.	ATE	<u> </u>
	TER		, <u>,,,,,,,,,,,,,,,,,,,,,,,,,,,,,,,,,,,,</u>	STRATA	50/11/12 IFI SECTION	NISHED, 11/12/12) 1. 1. 1.
AQUIFERS			DEPTH CASING & S	311515	· · · · · · · · · · · · · · · · · · ·		 j
DEPTH STRUCK	•		FEET COM & S		STRATA		
AQUIFER THICKNESS				•			:
STANDING WATER LEVEL			用				-
PUMP	00 0.125						:
DRAWDOWN LEVEL							* -
PUMP LEVEL							F1
DURATION HOURS							Ť
WATER °C						•	j.
TEMPERATURE TRANSMISSIBILITY						TI SHE	
STORAGE COEFF							<u> </u>
ANALYSES			_F			·	i l
BINOMIAL						170	
CLASSIFICATION T. D. S.							• :
CONDUCTIVITY							
TOTAL HARDNESS							<u>.</u>
CHLORIDE). ! !
BICARBONATE							•
CARBONATE		-					,
SULPHATE NITRATE							
FLUORIDE			-				ir ≠ :
SODIUM						and the second s	a to the second of the second
POTASSIUM							£ . f.
CALCIUM							<u>-</u> -
MAGNESIUM							e. P
							; r
<u> </u>						To an annual property of the contract of the c	. 171
REG. ANAL. No.			-				
EQUIPMENT,					·		
Wan 2 2 7 7		, <u>, , </u>					
Matted DAR	WIN 1150	1000				remental and the second	
1201 GR 791	099						i - L
REMARKS.							
,							

•	V.T.A. WAT	ER RESOURC	ES BRANCI	-1	•	
E	BORE	DATA	SHEE			
ME No. 2 Myilly F	oint .		INC	EX No.	80/208	
CALITY Darwin N.T.A.	Mylly 1	POINT.	REC	3. No.	954	
ертн 214 <i>//1-7</i>	 -		FIL	E No.		<u> </u>
ASINGS		PERFO			4	
OCATION / /	E	N SURFACE R.L.	B M LEVEL	DATUM		
ONTRACTOR.	DRILLE	R.	DATE STARTED. 2	20/12/12	CATE FINISHED.20/1/13	
WATER			STRATA	SECTION		
AQUIFERS		DEPTH CASING & US		STRATA		
PTH STRUCK		THE TOTAL OF				-
DUIFER THICKNESS			-		•	•
ANDING ATER LEVEL			TATELLE PROPERTY AND ADDRESS OF THE PROPERTY ADDRESS OF THE PROPERTY AND ADDRESS OF THE PROPERTY A			
MP G.P.H. 200						
LAWDOWN LEVEL 0.25				•		
PATION MOUSE			The state of the s			
RATION HOURS					•	
ATER OC						
MPERATURE VANSMISSIBILITY						
ORAGE COEFF			-			
ANALYSES						
NOMIAL						
ASSIFICATION						
ONDUCTIVITY			in the second se		;	
OTAL ARDNESS		1	i		ţ	
HLORIDE			granding and the state of the s		•	
CARBONATE						
ARBONATE						
JLPHATE						
TRATE						
DDIUM						
OTASSIUM						
ALCIUM					,	
AGNESIUM						
) ; ;
		4 4 1				
G. ANAL. No.			Transcript			2
UIPMENT.	. 					The second secon
Plated DARWIN	1:20,000				•	;
6.R. 79109						•
MARKS. Soc of the SEZ	OFF	 				
See also 953,	ソフク				· ·	

	Т.И	A. WATE	R RESOL	RCES	BRANCH	RN00095	5* ·- <u>:</u>
•	В	ORE	DATA	A S	HEET		
NAME No. 3 1	(yilly P	oint			INDEX N	80/127	
OCALITY Darwin		<u> </u>			REG. No	955	
DEPTH 21.3 - 6	6.75 1411				FILE No	J.	€
Casings				FORATION EENS	S		1.
OCATION 80 / 0°	7 /22.	20 E3.30	N SURFACE R.L.		B M LEVELR.L.	DATUM	. Flattern in
ONTRACTOR:		DRILLER.			DATE STARTED.19.2.	DATE 13 FINISHED25.3.1	3
TAW	ER			S	TRATA SEC		
AQUIFERS ·			DEPTH CASING O		· · · · · ·	RATA	
EPTH STRUCK			FEET	35			
QUIFER THICKNESS							*Marine
TANDING ATER LEVEL							
UMP G.P.H. 200	, -,25						
RAWDOWN LEVEL							
UMP LEYEL							
URATION HOURS							declara
L. S.W.L.							
YATER °C							\$ \$
RANSMISSIBILITY							
TORAGE COEFF.						•	
ANALYSES '							
INOMIAL LASSIFICATION						•	
ONDUCTIVITY			H			•	
OTAL							and the
ARDNESS HLORIDE							
ICARBONATE							, viet
ARBONATE							
ULPHATE							
ITRATE .							
LUORIDE							
ODIUM							E
OTASSIUM							a constant
ALCIUM							
AGNESIUM							
			<u>_</u>				
			月月				
EG ANAL. No.							
					ŧ		
Malted DA	Rwid 1	1:50,000					
		,					
GR. 7	4,044						
MARKS.	 						3
anche.							i.
							1
		1		1			1.

LOCALITY Near Nurses Quarters, Darwin REG. No. 2765 DEPTH Go's 18.3 Sifted FILE No. CASINGS - Well Surface Screens Screens LOCATION 80 07 /22.3 E 3.1 N SURFACE RL 96 LEVERL DATUM TOWN CONTRACTOR. DRILLER STRATED DATE FINSHED. WATER STRATA SECTION AQUIFERS DEPTH CASING W WATER STRATA DEPTH STRUCK AQUIFER LEVEL PLAN STRATA DEPTH STRUCK 24 30.2 9.2 PLAN PROMISE STRATA DEPTH STRUCK 22 PLAN PROMISE STRATA DEPTH STRUCK 24 30.2 9.2 PLAN PROMISE STRATA DEPTH STRUCK 25 PLAN PROMISE STRATA DEPTH STRUCK 26 PLAN PROMISE STRATA DEPTH STRUCK 2740 PLAN PROMISE STRATA DEPTH STRUCK 2750 PLAN PROMISE STRATA DATE STRATA SCCTION PLAN PROMISE STRATA DEPTH STRUCK 2750 PLAN PROMISE STRATA DEPTH STRUCK 2750 PLAN PROMISE STRATA DEPTH STRUCK 2750 PLAN PROMISE STRATA DATE STRATA SCCTION	•		В	OF	RE	D	A	REAL	A	cf	SI	HEI	ET WPT- H	housu	.				*.* ⁵
DEPTH Go 18.3 Sifted PERFORATIONS SCREENS	NAME Well											<u>.</u>	INDEX	No	,	<u>.</u>) 10/15	72	
CASINGS SERVINGS SCREENS SCREE	LOCALITY Near	Nurse	s Qua	rter	s, Dar	win			-	_	_ :		REG.			<u> </u>	2765		}
CASINGS - CONTRACTOR. LOCATION 30 0 7 / 22 3 E 3.1 N SURFACE RL SPET OF STARTE. WATER WATER WATER AQUIFERS DEPTH STRUCK AQUIFER THICKNESS STAIDING WATER LEVEL PUMP LEVEL DEPTH OF STRUCK PUMP G.P.H. CEST OF SW.L. WATER WATER STRATA DEPTH STRUCK AQUIFER THICKNESS STAIDING WATER LEVEL DEPTH STRUCK ACQUIFER THICKNESS STRATA ST	DEPTH 60/= 18	,3	Silte	d.				<u></u>					FILE	No.	. •			1	
OATE STARTED OATE	CASINGS -	well		· 				sc	Rε	EN	S					**			-
CONTRACTOR. WATER WATER STRATA SECTION STRATA STRATA STRATA DEPTH CASH C U STRATA ADUIFER THICKNESS STANDING WATER LEVEL PUMP G.P.H. TEST OCATEGO OCATEG	LOCATION 80 /	, 07	/ 22	. 3	E 3.1	N SUF	RFAC VEL	E 8.1	a p;	9 (O	Ġ´	LEVEL	ŁL.		DATU		<u>. </u>		
AQUIFERS DEPTH STRUCK AQUIFER THICKNESS STANDING MATER SEVEL PUMP LEVEL PUMP LEVEL DURATION HOURS G PANALYSES BINOMIAL T.D.S. COMPUCTIVITY TOTAL TOTAL CARBONATE CARBONATE CARBONATE SOLIPHATE NITRATE FLUORIDE SODIUM MAGNESIUM MAGNESI	CONTRACTOR.			_	DRILLER.							DATE							
DEPTH STRUCK ADUIFER THICKNESS STANDING WATER LEVEL 21 80-2 9-2 PUMP G.P.H. POPO PORMOOWN LEVEL PUMP LEVEL DURATION HOURS 4 COFTEST RL. S.W.L. WATER °C TEMPERATURE °C TEMP	,	WATE	3								ST	RATA	\ S	ECT	ION				1
DEPTH STRUCK ADUIFER THICKNESS STANDING WATER LEVEL 21 80-2 9-2 PUMP G.P.H. POPO PORMOOWN LEVEL PUMP LEVEL DURATION HOURS 4 COFTEST RL. S.W.L. WATER °C TEMPERATURE °C TEMP	AQUIFERS						HCA	SING	링	ä				STR	ATA				
AQUIFER THICKNESS STANDING WATER 1EVEL POMP G.P.H790 DRAWDOWN LEVEL POMP G.P790 DRAW	DEPTH STRUCK			<u> </u>					\exists	"			· · · · · · · ·			.= .			1
MATER LEVEL PUMP LEVEL PORAWDOWN LEVEL PUMP								-		-									- A confession by
PUMP POMP	STANDING WATER LEVEL	24	30∙2	<u>.</u> 9.2			-												
DRAWDOWN LEVEL 22 PUMP LEVEL	PUMP COU	1: 24																	***
DUBATION HOURS 4 RL. S.W.L. WATER TEMPERATURE °C TRANSMISSIBILITY © 9 0 STORAGE COEFE J ANALYSES BINOMIAL T. D. S. CONDUCTIVITY TOTAL HAPDRESS 78 73 CHLORIDE HACL 30 30 BICARBONATE CARBONATE SULPHATE NITRATE FLUORIDE SODIUM POTASSIUM CALCIUM MASNESIUM MASNESIUM MASNESIUM MASNESIUM MASNESIUM MASNESIUM MASNESIUM MASNESIUM MASNESIUM MASNESIUM MASNESIUM MASNESIUM MASNESIUM MASNESIUM MA	DRAWDOWN LEVEL		22		,														
RL. S.W.L. WATER TEMPERATURE TRANSMISSIBILITY STORAGE COEFF ANALYSES BINOMIAL BINOMIAL GASSIFICATION P.N. 7-5 7-5 T. D. S. CONDUCTIVITY TOTAL HARDNESS TP 13 CHLORIDE MACL SULPHATE NITRATE FLUORIDE SODIUM POTASSIUM CALCIUM MAGNESIUM MAGNESIUM MAGNESIUM MAGNESIUM MAGNESIUM	PUMP LEYEL		_				1												
WATER TEMPERATURE C TEMPERATURE C TEMPERATURE STORAGE COEFE J ANALYSES BINOMIAL GLASSIFICATION 2H. J 7.5 J 7.5 CONDUCTIVITY TOTAL HARDNESS 78 77 CHLORIDE ACL. 30 30 BICARBONATE CARBONATE SULPHATE NITRATE FLUORIDE SODIUM POTASSIUM CALCIUM MAGNESIUM MAGNESIUM LALCIUM MAGNESIUM MAGNESIUM LALCIUM MAGNESIUM L	DURATION HOURS		4				7												
TEMPERATURE TRANSMISSIBILITY SO OFF ANALYSES BINOMIAL CLASSIFICATION 8.1. 7.5. 7.5 T.D.S. CONDUCTIVITY TOTAL HARDNES 78 19 CHORIDE (act. 30 30 BICARBONATE CARBONATE SULPHATE NITRATE FLUORIDE SODIUM POTASSIUM CALCIUM MAGNESIUM MAGNESIUM MAGNESIUM MAGNESIUM FLUORIDE SODIUM MAGNESIUM MAGNESIUM MAGNESIUM MAGNESIUM FLUORIDE FLU							=									ii.			
STORAGE COEFF ANALYSES BINOMIAL CLASSIFICATION EN. 7.5 7.5 T.O.S. CONDUCTIVITY TOTAL HARDNESS 78 73 CHLORIDE HACL. 30 30 BICARBONATE CARBONATE SULPHATE NITRATE FLUORIDE SODIUM POTASSIUM CALCIUM MAGNESIUM MAGNESIUM PARE 135 133 BECANAL NO. 12714 12775 EDUIDMENT ALLER PORT TEST				<u> </u>		,	∄,				•					,			
ANALYSES BINOMIAL CLASSIFICATION 8H. 7:5 7:5 T. D. S. CONDUCTIVITY TOTAL HAPDNESS 79 73 CHLORIDE HACL. 30 30 BICARBONATE CARBONATE CARBONATE SULPHATE NITRATE FLUORIDE SODIUM POTASSIUM CALCIUM MAGNESIUM CALCIUM MAGNESIUM MAGNESIUM LETTE FLUORIDE SODIUM POTASSIUM CALCIUM MAGNESIUM LETTE FLUORIDE SODIUM POTASSIUM CALCIUM MAGNESIUM LETTE FLUORIDE SODIUM POTASSIUM CALCIUM MAGNESIUM EQUIPMENT FAR POLOTIEST			290		<u> </u>		-			1	,)
BINOMIAL CLASSIFICATION & 7.5 7.5 T. D. S. CONDUCTIVITY TOTAL HAPPNESS 78 73 CHLORIDE HACL 30 50 BICARBONATE CARBONATE CARBONATE SULPHATE NITRATE FLUORIDE SODIUM POTASSIUM CALCIUM MAGNESIUM MAGNESIUM MAGNESIUM LITTUE FUIDMENT 12775 EDUIDMENT FUIDMENT 12775 EDUIDMENT FUIDMENT FUIDMENT							=		1		ĺ								
CLASSIFICATION 24. 7.5 7.5 7.5 7.5 7.5 7.5 7.5 7.5 7.5 7.							_		PLANE AND A										
CONDUCTIVITY TOTAL HAPDNESS 78 73 CHLORIDE HACL 30 30 BICARBONATE CARBONATE CARBONATE SULPHATE NITRATE FLUORIDE SODIUM POTASSIUM CALCIUM MAGNESIUM MAGNESIUM 12715 EQUIPMENT 12715	BINOMIAL CLASSIFICATION 84	7.5	75																
TOTAL HAPPNESS 78 78 78 78 CHLORIDE HACL 30 30 CHLORIDE HACL 30 30 CHLORIDE HACL 30 30 CHLORIDE CARBONATE				<u> </u>	<u> </u>													5	
CHLORIDE MACL. 30 30 BICARBONATE CARBONATE SULPHATE NITRATE FLUORIDE SODIUM POTASSIUM CALCIUM MAGNESIUM MAGNESIUM 155 133 BEGANAL No. 127712 12778 EDUPMENT Label Potast TEST					-											,			
BICARBONATE CARBONATE SULPHATE NITRATE FLUORIDE SODIUM POTASSIUM CALCIUM MAGNESIUM ALK: 755 7/3 BEGANAL No. 12774 12775 EQUIPMENT HAR POST TEST	MARUNESS.	78	73	<u> </u>								•				4,	,		ļ
CARBONATE SULPHATE NITRATE FLUORIDE SODIUM POTASSIUM CALCIUM MAGNESIUM ### 155 /13 /13 BEGANAL No. 12774 12775 EQUIPMENT	ARCL,	30	30	-	-														,
SULPHATE NITRATE FLUORIDE SODIUM POTASSIUM CALCIUM MAGNESIUM MAGNESIUM ILTILE 12775 EQUIPMENT HAR PORT TEST			. =	ļ															İ
NITRATE FLUORIDE SODIUM POTASSIUM CALCIUM MAGNESIUM #IK 155 133 EQUIPMENT LINE POSTS TEST	·				-														
FLUORIDE SODIUM POTASSIUM CALCIUM MAGNESIUM ALK: 155 133 BEG ANAL No. 1277L 12775 EQUIPMENT L 100 POLY TEST									Ì										
POTASSIUM CALCIUM MAGNESIUM ALK: 135 133 REGANAL No. 1277L 12775 EQUIPMENT Langer Por Test																			
POTASSIUM CALCIUM MAGNESIUM ALK: 135 133 REGANAL No. 1277L 12775 EQUIPMENT Langer Por Test]												
MAGNESIUM AIK. 1/55 1/3 BEGANAL No. 12776 12775 EQUIPMENT									***************************************										
REGION 133 133 REGIONAL NO. 12775 EQUIPMENT				1			1									•			, 1
BECANAL NO. 12774 12775	MAGNESIUM		,								•								
REGIONALINO 12776 12775 12975	ALK.	133	133							4									- Appely(s)
EQUIPMENT SET POST TEST		en dise say		,								٠						<i>:</i>	4
EQUIPMENT SET HAVE POSSED TEST		1 2 2 2				.,_	-					1 13		i garte	بران المرانية عران الم			Marian Marian	
EQUIPMENT ALL POR TOTAL TEST AND THE STATE OF THE STATE O	REGINAL NO THE	12774	12775		1 49.00							i l Maria de la composición dela composición de la composición de la composición de la composición dela composición dela composición dela composición de la composición de la composición dela composición de la composición dela composició							1
Compression And Andrew Manual Andrew Manua	EQUIPMENT.	Por 7	TEST					に表現が		強いない									Security mental security

N.T.A. 152



....

NORTHERN TERRITORY ADMINISTRATION—WATER RESOURCES BRANCH

WATER ANALYSIS

Sample No. 70/1151		Date received in	Laboratory	10/8	3/70	
Fime and date of sampling	1150 Hr:	5.		6/8	/70	44441118644411868->8411FF89
Location and details	Darwin	Hospital	(Near Nurses	Quarters)	Well	EN 276
но - матак ставана повери повети резолители одржа се поветите се поветите		323311 WELA IN ELÇALIY ŞEÇAMİLANDAŞ	***************************************	ki fi pi i fi fri an i i corre ese e pres es c rassas e car	801	172
Analysis in parts per million—	p.p.m. (unless o	therwise stated)	- : -			
AppearanceConductivity (Micromhos/cm		4111 1100 4444 1	Taste and odour	***************************************		
at 25°C	-		pH	6.7		\$12411111111 PHPEHILZHIA
Total dissolved solids			Hardness, total			
Suspended solids			Hardness, temporar	y 112		
Total solids	A.J. 1.1. A.J. 1.1. 1.1. 1.1. 1.1. 1.1.		Hardness, permane	nt3	(XXX)	restaturo stos i mastri dint
nions—			Cations—			
Chloride	10	***************************************	Sodium	9	,,,,,,,,,,,,,,,,,,,,,,,,,,,,,,,,,,,,,,) by J. 1. 2. 2. 2. 2. 2. 2. 2. 2. 2. 2. 2. 2. 2.
Sulphate	14	,,,,,,,,,,,,,,,,,,,,,,,,,,,,,,,,,,,,,,,	Potassium	<u></u>	adyrriniaadd rhinadd rhinadd y	III AAAAA AA III II AA AA AA AA AA AA AA
Nitrate			Calcium	40	r- / 1111/71 1 / 1111-11/11-11/11-11/11-11/11-11/11-11/11-11/11-11/11-11/11-11/11-11/11-11/11-11/11-11/11-11/1	
Nitrite	***************************************	yng yr galainni had h bhirni a da yban ag heas an dan	Magnesium	A		1311115;2431111148
Carbonate	paus vyfi dyng i shi drywedd yn maedd digan am mae a		Ammoniacal nitroge	en	***************************************	1444 - 1460 - 1673 1684 16 164
Bicarbonate	137	annaphraines onessent	Iron	∦ 0.1		,,,,,,,,,,,,,,,,,,,,,,,,,,,,,,,,,,,,,,
Fluoride	0.1)PF}>14************************************	Aluminium	CHITTATHERANIEACHI WANIEACHA	22 de 197 222 de 299 17 11 11 12 17 17 17 1	
Silica		£(11414675571177375311111346311118444	Selenium	***************************************		
Вогоп			Arsenic	***************************************	·	>>>>
Alkalinity	112	111.18.12.11.11.14.14.14.17.14.45.42.18.44.44.44.44.44.44.44.44.44.44.44.44.44	Copper		31118844111177777777777871774174	11 FCWF-) \$4 1.1 FVW-7WA>>>>poolship* .
Tarbidity	1988 pp = 1.00.0074 = 0.0007771 = 0.00074 br pr 1941 dy b b 1941 d		Lead	,,,,,,,,,,,,,,,,,,,,,,,,,,,,,,,,,,,,,,		44.1 6 5 7 7 7 7 7 7 7 7 7 7 7 7 7 7 7 7 7 7
Phosphate	<u>/</u> 1		Manganese	,,,,,,,,,,,,,,,,,,,,,,,,,,,,,,,,,,,,,,,		***************************************
				M Don	he	
			Analys	sed by M. Dob	. 10. 70	

Date 30.10.70.

The sample as tested is chemically suitable for human consumption according to World Health Organisation drinking water standards.

N.T.A. 152



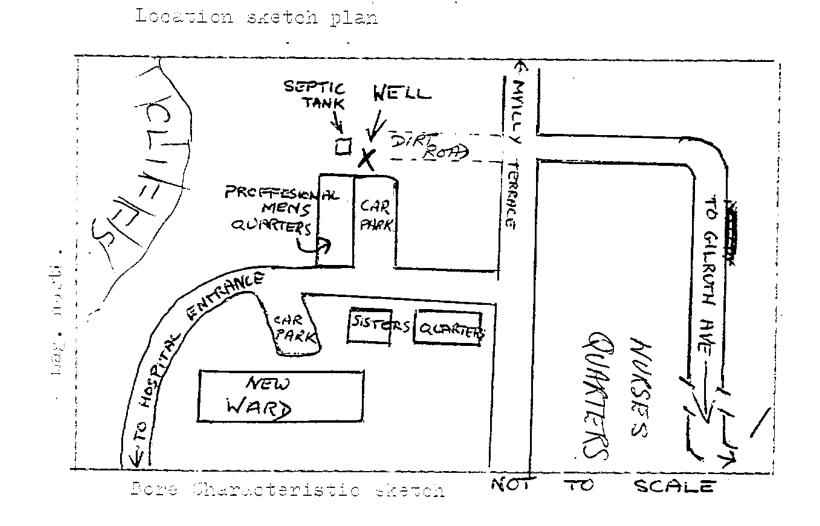
NORTHERN TERRITORY ADMINISTRATION—WATER RESOURCES BRANCH

WATER ANALYSIS

ime and date of sampling 0925 ATS.	548-70
	L = Well 35, 2765
and the second transfer that the second three to the second transfer the second transfer the second transfer transfer the second transfer transfer transfer the second transfer transfe	ear Nurses Quarters. 80/172
Analysis in parts per million— p.p.m. (unless otherwise	stated)—
Appearance	
Conductivity (Micromhos/cm²)	•
at 25°C236	
Total dissolved solids	Hardness, total
Suspended solids	Hardness, temporary
Total solids	Hardness, permanent 9
Anions—	Cations—
Chloride	Sodium
Sulphate	Potassium
Nitrate	Calcium
Nitrite	Magnesium
Carbonate	Ammoniacal nitrogen
Bicarbonate	_ Iron
Fluoride	Aluminium
Silica	Selenium
Вотоп	Arsenic
Alkalinity108	Copper
Turbidity	+ 1
	Manganese
·	
	Analysed by John B. Jonesi
	Date
	L/a.C.

MINES AND WATER RESOURCES BRANCH

**	PUMPING TEST REPORT
	(NEAR NURSES QUARTERS
	of Bore: U.F.L
Reg.	No: 27.65 Index No: 80 / 172 Date of Test 6/8/70
1.	Type of Bore: Production/Observation
2.	Standing water level at start of test: 32.35 feet.
3.	Total depth of bore: 61:3 feet.
4.	Diameter of casing:
5•	Pump suction set at:
6.	Pumping Rate: 550 G.P.H.
7.	Pumping water level maximum: 25:39feet.
8.	Water temperature:98°F.
9.	Point from where measurements are taken TOP OF HOLE see sketch over.
10.	Draw-down measurements taken: Yes/No, method used. MEGGER.
11.	Recovery measurements taken: Yes/No, method used:
12.	All measurements recorded in technical notebook no
13.	Type of pumping equipment used for test # JET PUMP
14.	Size of column and pump: # PUMP. 2" PLASTIC COLUMN
15.	Power unit used: VI-LIERS 4. STROKE H.P
16.	Starting time of test:
17.	Stopping time of test: 1200
18.	Duration of test:/80minutes.
19.	Water samples taken: at start of test, Bottle No. B.J!!
	Time0.9.25
	at finish of test, Bottle No. 39.37
	Time
20.	Is bore capped: SEE OWER PAGE
21.	Is concrete block cast:
22.	Height of casing above ground level:
Comme	nts:
Hotes	1. Give sketch of bore characteristics 2. Use one report for each bore used in test, e.g. Observation Bores. Officer in Charge of Test.




MEASURING
POINT

6 concrete
Pipe

OLD PRAW PLUNGER.
PUMP.

This well has a plate ment or block on it and is grassed over. A 6" concrete juje is the only opening at the surface.



¥/C/4/5

· 26 August 1970

Director of Health, P. O. Box 147, DARSES N.P. 5794

RN. 2765.

(Your 68/1233(16) of 6.7.70 refers)

Various boros and wells in the hespital area were imprected during early luguet. Only one well was considered to be worth testing.

The test showed that the well was only capable of yielding approximately 2,000 gallons per lay. With this small supply it is not considered to be worth equipping. The well in question is located as shown on the attached sketch plan.

- (M. R. FINGER)
Assistant Miministrator (E. & S.A.)

Enc:

Mines and Water Resources Branch DARWIN.

SENICR ENGINEER (GROUNDWATER):

WATER SUPPLY - DARWIN HOSPITAL

The Darwin Hospital area was visited on 13/7/70 and a well and a bore were inspected. The bore was back-filled to within 2ft from the surface. The well has a cement cover with two openings. One opening is a 2ft length of earthenware pipe and the other is part of an old pump.

- 2. The well has been tested once before. There was slow recovery once the water in the well was pumped out.
- 3. The bore is now useless and cannot be tested. No other source of water was found.

B. HEWEIT TOI

Mines and Water Resources Branch, N.T. Administration, DARWIN.

7 August 1970

Senior Ingineer Groundwater:

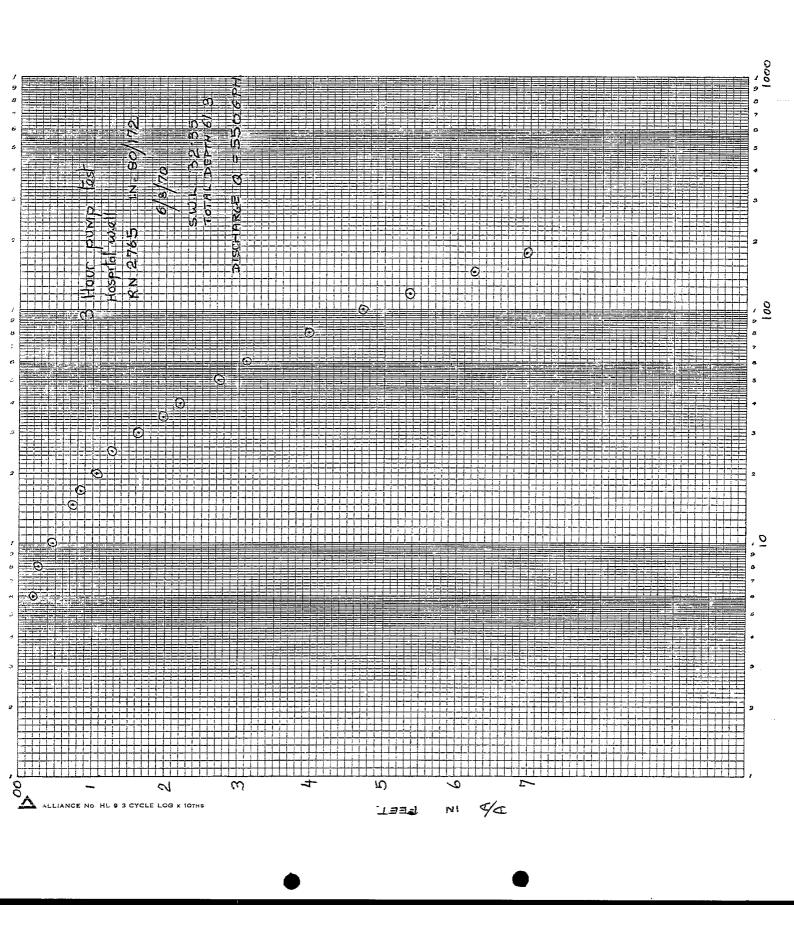
Punc Test of Well in Darwin Hospital Grounds RN 2765


A test was run on this core to establish the supply on 6/8/70.

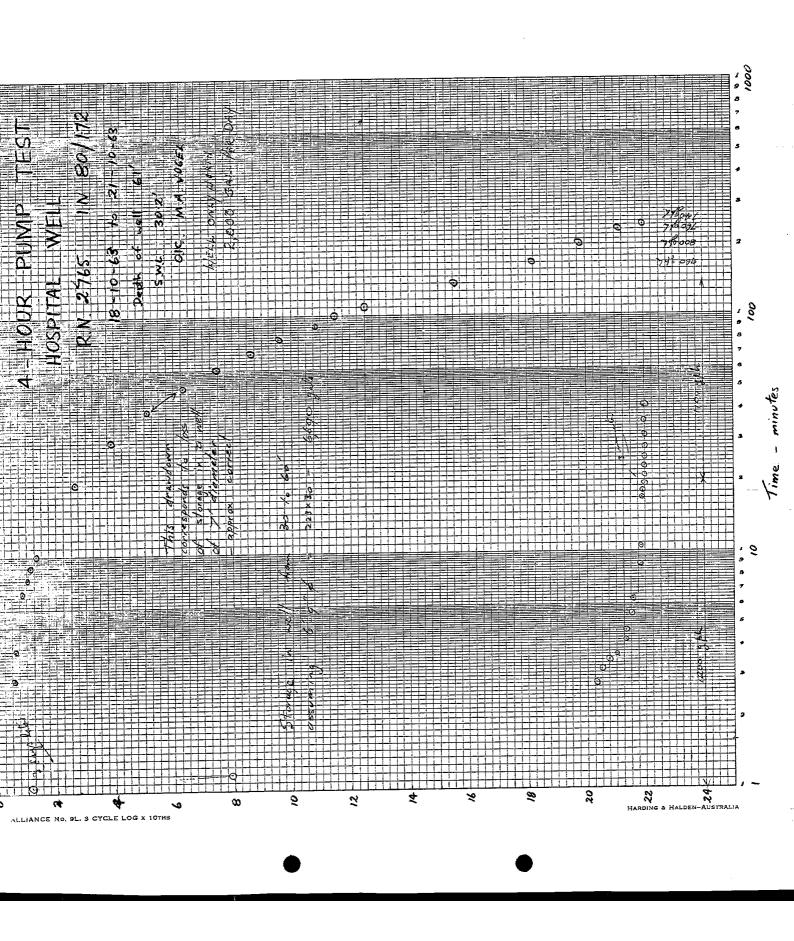
- The standing water level was 32.35' and total depth 61.3'. The well is overed with a concrete slab and grassed over but records show it tobs feet square.
- The test was carried out with a jet pump ouples to a 12" centrifugal pump discharge being 550 g.p.h. After 180 minutes the test was stopped due to trouble with the pump engine. Draw-down after 180 minutes was 6.96'.
- The pump would not operate efficiently near the bottom of the weld (due possibly to sitting up) and was set at 13' below S.W.L. The water was clear throughout the test.
- Recovery readings were taken and have been submitted for analysis.
- 6 <u>all information</u> is shown in Technical note book No.531 and on the attached graphs.
- 7 It should be noted that a septic tank is approximately 8 10 yds NW of the well.


Medical on party of the service of t

(B. ATKINS)









531.

NORTHERN TERRITORY ADMINISTRATION
MINES-WATER RESOURCES BRANCH
GROUNDWATER SECTION

TECHNICAL NOTES

PROJECT PUMP	TEST OF WELL
IN DARWIN	HOSPITAL GROUNDS
	R.N.2765

Back Signature

N.T.A. 141A

INDEX

Description	Page
BORE DETAILS	1
BORE NAME HOSPITAL WELL REG NO 2765	
TOTAL DEPTH 61.3	
CASING DETAILS 7' WELL	
DRANDOWN MEMSURED WITH MEDGER	
MEASURING POINT TOP OF HOLE PUMP USED JET PUMP	
PUMP SETTING 13	
DISCHARGE MENSURED BY 4 GALLON DRU	M
LOCATION OF BORE DARWIN HOSPITAL	
ACTUAL TIME TEST COMMENCED COOD	
BURATION 180 MINUTES	

-	دلماء	-50	.7-		
	460	 ーンム	15	EB	

DRAN DOWN					5.W.L.=52:55 FEET								
		DKAW ;	DOLIN				3						
ACTUAL TIME	TIME SINCE FUMPING STARTED	DRAW DOWN IN	DISCHARGE MEASURED BY	DISCHARGE	REMAI	eks.	ACTUAL TIME	PRODUCTION OF THE PROPERTY OF	DOWN	DISCHARGE MERSORE)	DISCHARGE		
C.S.T.	t mins		59alis secs	G.P.H.			e.s.T.	STARTED	FEET	Agalin see	HOUR	REM	RHS
0900	1												
	2												
	3				01 1								
	4	ļ			Class D	ler							
	5	l u l .			<u> </u>						- 1		
	6	1 2 2	4				4	.					
	7	117	700-										
	8	.4161.0	732.5	550									
	9	Ha-					-						
	10	46					1						
	15	1:05	1				1			1			
	25	1.05			e I.	PTII	1						
	30	1.62	32.5	550	Sample	וושו	1	949 t 1710 mm t 1400 m		1		, ,	
	35	1.97	32.3				1						
	40	2.20					1				1		
	50	2.71											
1000	60	3.1											
	80	3.96					1				·		
	100	4.70											
1100	120	5.35	32.5.	550									
	150	6.21											
1200	130	6.96		1150	Sample	3537							
					•								

6/8/70

	7	ø
	6	2
		4

	R	ECOVER)	_										
ACTUAL TIME C.S.T.	PUMPING-	TIME SINCE PUMPING STOPPED LI MINS	RESIDUAL DRAW DOWN SI	CAZCULATE RECOVERY (S-S,)	£ ,		ACTUAL TIME C.S.T.	SINCE PUMPING- STARTED	THME SINCE PUMPING STOPPED	RESIDU L DRAW DOWN S.	CALCULATE RECOVER		
1201	184	1	6.95									•	
		2	6.95										
		2	6.95										
			6.95	112									
		5	6.94										
		6							in the second				
		8											
	190	10	6.89										
		15	6.89										
	200	20	6.84						engelia il la compania de la compani				
		25	6.80										
	210	30	6.79			1							
	220	40	6.69										
	230	50	6.60			ļ I							
1300	240	60	6.51										
	260	86				1							
	280	100			*******								
1400	300	120	6.00										
1500	360	180	5.50.			1							
0900.	1540.	1360	1.27										
						1							
1													
								-					

APPENDIX F

Historic Aerial Imagery



Photo 1 1941




Photo 2 1975





Photo 4 2008





Photo 6 2010





Photo 8 2014





Photo 10 2016



APPENDIX G

Photography log – Initial Site Inspection



Photo 1 Collapsed walking track adjacent to foreshore




Photo 2 Evidence of dumping in Mindil Creek



Photo 3 Reference to historic dumping on information signs

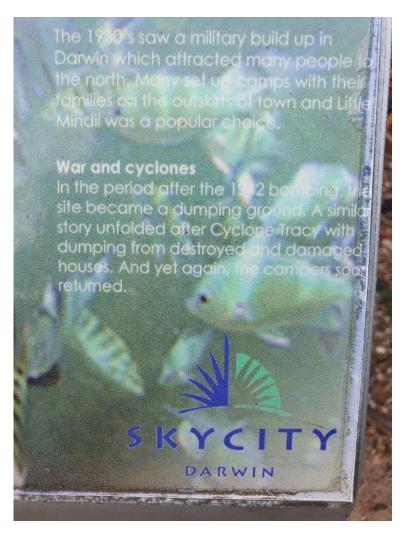


Photo 4 Underground services





Photo 5 Pedestrian access across site



Photo 6 Environmental weeds



ASIA PACIFIC OFFICES

BRISBANE

Level 2, 15 Astor Terrace Spring Hill QLD 4000 Australia

T: +61 7 3858 4800 F: +61 7 3858 4801

MELBOURNE

Suite 2, 2 Domville Avenue Hawthorn VIC 3122 Australia

T: +61 3 9249 9400 F: +61 3 9249 9499

SYDNEY

2 Lincoln Street Lane Cove NSW 2066

Australia T: +61 2 9427 8100 F: +61 2 9427 8200

AUCKLAND

68 Beach Road Auckland 1010 New Zealand T: +64 27 441 7849

CANBERRA

GPO 410 Canberra ACT 2600 Australia

T: +61 2 6287 0800 F: +61 2 9427 8200

NEWCASTLE

Australia

10 Kings Road New Lambton NSW 2305

T: +61 2 4037 3200 F: +61 2 4037 3201

TAMWORTH

PO Box 11034 Tamworth NSW 2340 Australia

M: +61 408 474 248 F: +61 2 9427 8200

NELSON

5 Duncan Street Port Nelson 7010 New Zealand T: +64 274 898 628

DARWIN

5 Foelsche Street Darwin NT 0800 Australia

T: +61 8 8998 0100 F: +61 2 9427 8200

PFRTH

Ground Floor, 503 Murray Street Perth WA 6000 Australia T: +61 8 9422 5900

T: +61 8 9422 5900 F: +61 8 9422 5901

TOWNSVILLE

Level 1, 514 Sturt Street Townsville QLD 4810 Australia

T: +61 7 4722 8000 F: +61 7 4722 8001

NEW PLYMOUTH

Level 2, 10 Devon Street East New Plymouth 4310 New Zealand

MACKAY

21 River Street Mackay QLD 4740 Australia

T: +61 7 3181 3300

ROCKHAMPTON

rockhampton@slrconsulting.com M: +61 407 810 417

